VISA

Visa / MasterCard accepted.

MEETINGS



Clarendon Lodge #700 AF&AM Stated meeting: Second Mondays, 7:30 p.m. Refreshments at 6:30 p.m. Practice: Fourth Mondays, 7 p.m. Roger Estlack - W.M., Grett Betts - Secretary. 2 B 1, ASK 1



Donley County Memorial Post 7782 Veterans of Foreign Wars. Meets first Tuesday at 7 p.m.



Clarendon Lions Club Regular meeting each Tuesday at noon. Scarlet Estlack, Boss Lion. Roger Estlack, Secretary

Clarendon Chamber of Commerce Regular meeting 1st Thursday each month at 6:00 p.m. at the Clarendon Visitor Center.

Big E Meeting Listings

only \$8.50 per month. Call 874-2259 to have your club or organization meeting listed.

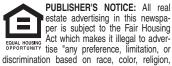
ANNOUNCEMENTS

FACILITIES AVAILABLE - Family Reunions, Receptions, Business Meetings, Club Functions, and more. Clarendon Lions Hall. 111 W. Fourth. Call 874-2259 for rental

> Saints' Roost Museum 610 East Harrington Tuesday - Saturday

10 a.m. to 5 p.m. Open for appointments.

Call 874-2746.



sex, handicap, familial status, or national origin, or an intention, to make any such preference, limitation, or discrimination." Familial status includes children under the age of 18 living with parents or legal custodians, pregnant women, and people securing custody of children under 18. This newspaper will not knowingly accept any advertising for real estate which is in violation of the law. Our readers are hereby informed that all dwellings advertised in this newspaper are available on an equal opportunity basis. To complain of discrimination, call HUD toll-free at 1-800-669-9777. The toll-free telephone number of the

hearing impaired is 1-800-927-9275.


CLASSIFIED AD RATES are \$8.00 for the first 15 words and 15¢ for each additional word. Special typefaces or boxes are extra-


THANK YOU NOTES are \$10.00 for the first 40 words and 15¢ for each additional word. **DEADLINES** are 5:00 p.m. each Monday, subject to change for special editions and holidays.

PREPAYMENT IS REQUIRED on all ads except for customers with established accounts. ERRORS: Check your ad on its first printing.

Errors not corrected within ten days of the first printing are the responsibility of the advertiser.

PUZZLE SOLUTION





Need To Sell It?

Why not put it in the **Big-E Classifieds?**

874-2259

FOR RENT

FOR RENT: 3 bedroom house. Call 678-1825

FOR RENT: Efficiency apartments, 1 bedroom (all bills paid) & 2 bedroom (all bills paid except electric). Call Tommy 576-9321.

FOR RENT: 3 bedroom house, 1 bath, large fenced backyard, central heat and

air. Must have references. FOR RENT: 617 West 6th Street. 3 bed-

room house, 1 bath. Call 359-1199 for more information.

SERVICES

NEED A MINISTER? Call 205-1015.

GOT **GOPHERS?**

Call the Gopher Ladv 205-0269.

HELP WANTED

BEST WESTERN PLUS RED RIVER INN is taking applications for a Housekeeping Attendant. Competitive starting wage. Raises based on performance. Pool and fitness center privileges. Paid vacation. One meal and uniforms provided. Please apply in person.

THE CITY OF CLARENDON is accepting applications for a Public Works Employee-full time (Water/Wastewater Operator). Applicants must have a valid driver's license, and be able to pass a drug/alcohol screen. Successful candidates must be able to perform a variety of tasks associated with safe and proper operations of water-wastewater department equipment, maintenance of vehicles and equipment, proper use of hand tools and power equipment, repair and maintenance of waterwastewater equipment, and knowledge of proper use of personal protective equipment and have received a High School diploma or GED. Applications and a full job description are available at City Hall, 119 S. Sully, P.O. box 1089 Clarendon Texas 79226. Applications will be accepted until 12:00 noon on January 20, 2020. The City of Clarendon is an Equal Opportunity Employer.

SHERIFF'S SALE

NOTICE OF SHERIFF'S SALE THE STATE OF TEXAS **COUNTY OF DONLEY**

virtue of Tax Warrant issued out of the 100th District Court of Donley County, Texas in Cause # DTX-19-07559 on the 3rd day of January, 2020, by the Clerk thereof, and to me as Sheriff, directed and delivered, I will proceed to sell at 11:00 am on the 4th day of February, 2020 at the steps of the East Door of Texas, the properties described below:

Cause No DTX-19-07559 City of Howardwick, et al vs. Owners of Various

Properties Located Within the City Limits of Howardwick, Texas. Legal Description: TRACT 1: Lot Four Hundred and Ninety-six

(496), of the Arrowhead Section, of Sherwood Shores IX, an addition to the City of Howardwick, Donley County, Texas (R7224)

TRACT 2: Lot Four Hundred and Ninety-five (495), of the Arrowhead Section, of Sherwood Shores IX, an addition to the City of Howardwick, Donley County, Texas (R7223)

TRACT 3: Lot Seventy-three (73), of the Arrowhead Section, of Sherwood Shores IX, an addition to the City of Howardwick, Donley County, Texas (R6917)

TRACT 4: Lot Four Hundred and Ninety-seven (497), of the Arrowhead Section, of Sherwood Shores IX, an addition to the City of Howardwick, Donley County, Texas (R7225) **TRACT 5:** Lot Twenty-two (22), of the Saint's

Roost Section I, a subdivision out of Survey 2, Block C-3, C.D. Ferris Survey, according to the Plat thereof recorded in Volume 134, Page 53, Deed Record of Donley County, Texas (R9591) TRACT 6: Lot Twenty-four (24) of the Saint's Roost Section I. a subdivision out of Survey 2. Block C-3, C.D. Ferris Survey, according to the

SHERIFF'S SALE

Plat thereof recorded in Volume 134, Page 53, Deed Record of Donley County, Texas (R9593) TRACT 7: Lot Thirty-one (31), of the Saint's Roost Section I, a subdivision out of Survey 2, Block C-3, C.D. Ferris Survey, according to the Plat thereof recorded in Volume 134, Page 53, Deed Record of Donley County, Texas (R9598) TRACT 8: Lot Thirty-one (31), Saint's Roost Section II, a subdivision out of Survey 2, Block C-3, C.D. Ferris Survey, according to the Plat thereof recorded in Volume 176. Page 398. Deed Record, Donley County, Texas (R9866) TRACT 9: Lot Eighty-seven (87), of Peyton Place, Sherwood Shores IX, an addition to the City of Howardwick, Donley County, Texas, as shown by a map recorded in Volume 133, Page 655. of the Plat Records of Donley County,

TRACT 10: Lot Twenty-six (26), of Peyton Place, Sherwood Shores IX, an addition to the City of Howardwick, Donley County, Texas (R8771) **TRACT 11:** Lot Twelve (12), of Peyton Place, Sherwood Shores IX, an addition to the City of Howardwick, Donley County, Texas, as shown by a map recorded in Volume 133, Page 655,

of the Plat Records of Donley County, Texas (R8756) TRACT 12: Lot Six (6), of Peyton Place, Sherwood Shores IX, an addition to the City of Howardwick, Donley County, Texas, as shown by a map recorded in Volume 133, Page 655, of the Plat Records of Donley County, Texas

(R8750) TRACT 13: Lot One Hundred and Thirty-two (132), of the Saint's Roost Section I, a subdivision out of Survey 2, Block C-3, C.D. Ferris Survey, according to the Plat thereof recorded in Volume 134, Page 53, Deed Record of

Donley County, Texas (R9687) TRACT 14: Lot One Hundred and Thirty-three (133), of the Saint's Roost Section I, a subdivision out of Survey 2, Block C-3, C.D. Ferris Survey, according to the Plat thereof recorded in Volume 134, Page 53, Deed Record of Donley County, Texas (R9688)

TRACT 15: Lot One Hundred and Thirty-four (134), of the Saint's Roost Section I, a subdivision out of Survey 2, Block C-3, C.D. Ferris Survey, according to the Plat thereof recorded in Volume 134, Page 53, Deed Record of Donley County, Texas (R9689)

TRACT 16: Lot One Hundred and Thirty-five (135), of the Saint's Roost Section I, a subdivision out of Survey 2, Block C-3, C.D. Ferris Survey, according to the Plat thereof recorded in Volume 134. Page 53. Deed Record of Donley County, Texas (R9690) TRACT 17: Lot Thirty-two (32), Saint's Roost

ction II, a subdivision out of Survey 2, Block C-3, C.D. Ferris Survey, according to the Plat thereof recorded in Volume 176, Page 398, Deed Record, Donley County, Texas (R9867) TRACT 18: Lot Thirty-three (33), Saint's Roost Section II, a subdivision out of Survey 2, Block C-3, C.D. Ferris Survey, according to the Plat thereof recorded in Volume 176, Page 398, Deed Record, Donley County, Texas (R9868) **TRACT 19:** Lot Thirty-four (34), Saint's Roost Section II, a subdivision out of Survey 2, Block C-3, C.D. Ferris Survey, according to the Plat thereof recorded in Volume 176, Page 398, Deed Record, Donley County, Texas (R9869) **TRACT 20:** Lot Thirty-five (35), Saint's Roost Section II, a subdivision out of Survey 2, Block C-3, C.D. Ferris Survey, according to the Plat thereof recorded in Volume 176, Page 398, Deed Record, Donley County, Texas (R9870) TRACT 21: Lot Thirty-six (36), Saint's Roost

Section II. a subdivision out of Survey 2. Block C-3, C.D. Ferris Survey, according to the Plat Deed Record, Donley County, Texas (R9871) TRACT 22: Lot Thirty-seven (37), Saint's Roost Section II, a subdivision out of Survey 2, Block C-3, C.D. Ferris Survey, according to the Plat thereof recorded in Volume 176, Page 398, Deed Record, Donley County, Texas (R9872) TRACT 23: Lot Thirty-eight (38), Saint's Roost Section II, a subdivision out of Survey 2, Block C-3, C.D. Ferris Survey, according to the Plat thereof recorded in Volume 176, Page 398,

Deed Record, Donley County, Texas (R9873) TRACT 24: Lot Forty (40), Saint's Roost Section II, a subdivision out of Survey 2, Block C-3, C.D. Ferris Survey, according to the Plat thereof recorded in Volume 176, Page 398, Deed Record, Donley County, Texas (R9875) TRACT 25: Lot Forty-one (41), Saint's Roost Section II, a subdivision out of Survey 2, Block C-3, C.D. Ferris Survey, according to the Plat thereof recorded in Volume 176, Page 398, Deed Record, Donley County, Texas (R9876) TRACT 26: Lot Forty-four (44), Saint's Roost Section II, a subdivision out of Survey 2, Block C-3, C.D. Ferris Survey, according to the Plat thereof recorded in Volume 176, Page 398, Deed Record, Donley County, Texas (R9879) TRACT 27: Lot Forty-eight (48), Saint's Roost

Section II, a subdivision out of Survey 2, Block

C-3, C.D. Ferris Survey, according to the Plat

thereof recorded in Volume 176, Page 398,

Deed Record, Donley County, Texas (R9883)

SHERIFF'S SALE

TRACT 28: Lot Thirty-nine (39), Saint's Roost Section II, a subdivision out of Survey 2, Block C-3, C.D. Ferris Survey, according to the Plat thereof recorded in Volume 176, Page 398, Deed Record, Donley County, Texas (R9874) **TRACT 29:** Lot Fifty-one (51), Saint's Roost Section II, a subdivision out of Survey 2, Block C-3, C.D. Ferris Survey, according to the Plat thereof recorded in Volume 176, Page 398, Deed Record, Donley County, Texas (R9886) TRACT 30: Lot Sixty (60), Saint's Roost Section II, a subdivision out of Survey 2, Block C-3, C.D. Ferris Survey, according to the Plat

thereof recorded in Volume 176, Page 398, Deed Record, Donley County, Texas (R9894) TRACT 31: Lot Eighty-one (81), Saint's Roost Section II. a subdivision out of Survey 2. Block C-3, C.D. Ferris Survey, according to the Plat thereof recorded in Volume 176, Page 398, Deed Record, Donley County, Texas (R9913)

TRACT 32: Lot Ninety (90), Saint's Roost Section II, a subdivision out of Survey 2, Block C-3, C.D. Ferris Survey, according to the Plat thereof recorded in Volume 176, Page 398, Deed Record, Donley County, Texas (R9922) TRACT 33: Lot Ninety-four (94), Saint's Roost Section II, a subdivision out of Survey 2, Block C-3. C.D. Ferris Survey, according to the Plat

thereof recorded in Volume 176, Page 398, Deed Record, Donley County, Texas (R9925) TRACT 34: Lot Ninety-six (96), Saint's Roost Section II, a subdivision out of Survey 2, Block C-3, C.D. Ferris Survey, according to the Plat thereof recorded in Volume 176, Page 398,

Deed Record, Donley County, Texas (R9927) TRACT 35: Lot Ninety-seven (97), Saint's Roost Section II, a subdivision out of Survey 2, Block C-3, C.D. Ferris Survey, according to the Plat thereof recorded in Volume 176, Page 398, Deed Record, Donley County, Texas (R9928) TRACT 36: Lot Ninety-eight (98), Saint's Roost Section II, a subdivision out of Survey 2, Block C-3, C.D. Ferris Survey, according to the Plat thereof recorded in Volume 176, Page 398.

Deed Record, Donley County, Texas (R9929) TRACT 37: Lot Ninety-nine (99), Saint's Roost Section II, a subdivision out of Survey 2, Block C-3, C.D. Ferris Survey, according to the Plat thereof recorded in Volume 176, Page 398, Deed Record, Donley County, Texas (R9930) TRACT 38: Lot One Hundred (100), Saint's

Roost Section II, a subdivision out of Survey 2, Block C-3, C.D. Ferris Survey, according to the Plat thereof recorded in Volume 176, Page 398, Deed Record, Donley County, Texas (R9931) TRACT 39: Lot One Hundred and One (101),

Saint's Roost Section II, a subdivision out of Survey 2, Block C-3, C.D. Ferris Survey, according to the Plat thereof recorded in Volume 176, Page 398, Deed Record, Donley County, Texas TRACT 40: Lot One Hundred and Two (102),

Survey 2, Block C-3, C.D. Ferris Survey, according to the Plat thereof recorded in Volume 176, Page 398, Deed Record, Donley County, Texas TRACT 41: Lot One Hundred and Three (103), Saint's Roost Section II, a subdivision out of Survey 2, Block C-3, C.D. Ferris Survey, accord-

Saint's Roost Section II, a subdivision out of

Page 398, Deed Record, Donley County, Texas TRACT 42: Lot One Hundred and Four (104) Saint's Roost Section II, a subdivision out of Survey 2, Block C-3, C.D. Ferris Survey, according to the Plat thereof recorded in Volume 176. Page 398, Deed Record, Donley County, Texas

ing to the Plat thereof recorded in Volume 176

TRACT 43: Lot One Hundred and Six (106) Saint's Roost Section II, a subdivision out of Survey 2, Block C-3, C.D. Ferris Survey, according to the Plat thereof recorded in Volume 176. Page 398, Deed Record, Donley County, Texas

TRACT 44: Lot One Hundred and Thirty-three (133), Saint's Roost Section II, a subdivision out of Survey 2, Block C-3, C.D. Ferris Survey, according to the Plat thereof recorded in Volume 176, Page 398, Deed Record, Donley

County, Texas (R9961) TRACT 45: Lot One Hundred and Thirty-four (134), Saint's Roost Section II, a subdivision out of Survey 2, Block C-3, C.D. Ferris Survey, according to the Plat thereof recorded in Volume 176, Page 398, Deed Record, Donley

County, Texas (R9962) TRACT 46: Lot One Hundred and Thirty-seven (137), Saint's Roost Section II, a subdivision out of Survey 2, Block C-3, C.D. Ferris Survey, according to the Plat thereof recorded in Volume 176, Page 398, Deed Record, Donley County, Texas (R9965)

TRACT 47: Lot One Hundred and Fifty-seven (157), Saint's Roost Section II, a subdivision out of Survey 2, Block C-3, C.D. Ferris Survey, according to the Plat thereof recorded in Volume 176, Page 398, Deed Record, Donley County, Texas (R9985) TRACT 48: Lot One Hundred and Sixty-six

(166), Saint's Roost Section II, a subdivision

SHERIFF'S SALE

out of Survey 2, Block C-3, C.D. Ferris Survey, according to the Plat thereof recorded in Volume 176, Page 398, Deed Record, Donley County. Texas (R9993) TRACT 49: Lot One Hundred and Sixty-seven (167), Saint's Roost Section II, a subdivision out of Survey 2, Block C-3, C.D. Ferris Survey,

according to the Plat thereof recorded in Volume 176, Page 398, Deed Record, Donley County, Texas (R9994) TRACT 50: Lot One Hundred and Sixty-eight (168), Saint's Roost Section II, a subdivision out of Survey 2, Block C-3, C.D. Ferris Survey, according to the Plat thereof recorded in

Volume 176. Page 398. Deed Record, Donley County, Texas (R9995) TRACT 51: Lot One Hundred and Sixty-nine (169), Saint's Roost Section II, a subdivision out of Survey 2, Block C-3, C.D. Ferris Survey, according to the Plat thereof recorded in Volume 176. Page 398. Deed Record, Donley

County, Texas (R9996) TRACT 52: Lot One Hundred and Seventy (170), Saint's Roost Section II, a subdivision out of Survey 2, Block C-3, C.D. Ferris Survey, according to the Plat thereof recorded in Volume 176, Page 398, Deed Record, Donley County, Texas (R9997)

TRACT 53: Lot One Hundred and Five (105), Saint's Roost Section II, a subdivision out of Survey 2, Block C-3, C.D. Ferris Survey, according to the Plat thereof recorded in Volume 176, Page 398, Deed Record, Donley County, Texas

TRACT 54: Lot One Hundred and Seventy-one (171), Saint's Roost Section II, a subdivision out of Survey 2, Block C-3, C.D. Ferris Survey, according to the Plat thereof recorded in Volume 176, Page 398, Deed Record, Donley County, Texas (R9998)

TRACT 55: Lot One Hundred and Seventy-two (172), Saint's Roost Section II, a subdivision out of Survey 2, Block C-3, C.D. Ferris Survey, according to the Plat thereof recorded in Volume 176, Page 398, Deed Record, Donley County, Texas (R9999)

TRACT 56: Lot One Hundred and Seventy three (173), Saint's Roost Section II, a subdivision out of Survey 2, Block C-3, C.D. Ferris Survey, according to the Plat thereof recorded in Volume 176, Page 398, Deed Record, Donley County, Texas (R10000)

TRACT 57: Lot One Hundred and Seventy-four (174), Saint's Roost Section II, a subdivision out of Survey 2, Block C-3, C.D. Ferris Survey, according to the Plat thereof recorded in Volume 176, Page 398, Deed Record, Donley County, Texas (R10001) TRACT 58: Lot One Hundred and Seventy-five

(175), Saint's Roost Section II, a subdivision out of Survey 2, Block C-3, C.D. Ferris Survey, according to the Plat thereof recorded in Volume 176, Page 398, Deed Record, Donley County, Texas (R10002) TRACT 59: Lot Thirteen (13), of Peyton Place,

Sherwood Shores IX an addition to the City of Howardwick, Donley County, Texas, as shown by a map recorded in Volume 133, Page 655, of the Plat Records of Donley County, Texas TRACT 60: Lot Fourteen (14), of Peyton Place,

Sherwood Shores IX, an addition to the City of Howardwick, Donley County, Texas, as shown by a map recorded in Volume 133, Page 655, of the Plat Records of Donley County, Texas (R8758) TRACT 61: Lot One Hundred and Thirty-nine

(139), of Pevton Place, Sherwood Shores IX, an addition to the City of Howardwick, Donley Jounty, Volume 133, Page 655, of the Plat Records of Donley County, Texas (R8846) TRACT 62: Lot Two Hundred and Fifty-two

(252), of Peyton Place, Sherwood Shores IX, an addition to the City of Howardwick, Donley County, Texas, as shown by a map recorded in Volume 133, Page 655, of the Plat Records of Donley County, Texas (R8923) **TRACT 63:** Lot Two Hundred and Fifty-six

(256), of Peyton Place, Sherwood Shores IX, an addition to the City of Howardwick, Donley County, Texas, as shown by a map recorded in Volume 133, Page 655, of the Plat Records of Donley County, Texas (R8927) TRACT 64: Lot Two Hundred and Sixty-seven

(267), of Peyton Place, Sherwood Shores IX, an addition to the City of Howardwick, Donley County, Texas, as shown by a map recorded in Volume 133, Page 655, of the Plat Records of Donley County, Texas (R8936)

TRACT 65: Lot Thirty-two (32), of the Saint's

Roost Section I, a subdivision out of Survey 2, Block C-3, C.D. Ferris Survey, according to the Plat thereof recorded in Volume 134, Page 53, Deed Record of Donley County, Texas (R9599) **TRACT 66:** Lot Nineteen (19), of the Saint's Roost Section I, a subdivision out of Survey 2, Block C-3, C.D. Ferris Survey, according to the Plat thereof recorded in Volume 134, Page 53, Deed Record of Donley County, Texas (R9589) TRACT 67: Lot Thirteen (13), of the Saint's

SHERIFF'S SALE

Roost Section I, a subdivision out of Survey 2, Block C-3, C.D. Ferris Survey, according to the Plat thereof recorded in Volume 134, Page 53, Deed Record of Donley County, Texas (R9586) TRACT 68: Lot One Hundred and Fifty-six (156), Saint's Roost Section II, a subdivision out of Survey 2, Block C-3, C.D. Ferris Survey, according to the Plat thereof recorded in Volume 176, Page 398, Deed Record, Donley County, Texas (R9984)

TRACT 69: Lot One Hundred and Fifty-four (154), Saint's Roost Section II, a subdivision out of Survey 2, Block C-3, C.D. Ferris Survey, according to the Plat thereof recorded in Volume 176, Page 398, Deed Record, Donley County, Texas (R9982)

TRACT 70: Lot Eighty-seven (87), Saint's Roost Section II, a subdivision out of Survey 2, Block C-3, C.D. Ferris Survey, according to the Plat thereof recorded in Volume 176, Page 398, Deed Record, Donley County, Texas (R9919) TRACT 71: Lot Eighty-six (86), Saint's Roost

Section II, a subdivision out of Survey 2, Block C-3, C.D. Ferris Survey, according to the Plat thereof recorded in Volume 176, Page 398, Deed Record, Donley County, Texas (R9918) TRACT 72: Lot Sixty-six (66), Saint's Roost Section II. a subdivision out of Survey 2. Block

C-3, C.D. Ferris Survey, according to the Plat thereof recorded in Volume 176, Page 398, Deed Record, Donley County, Texas (R9899) TRACT 73: Lot Sixty-five (65), Saint's Roost Section II. a subdivision out of Survey 2. Block C-3. C.D. Ferris Survey, according to the Plat thereof recorded in Volume 176, Page 398, Deed Record, Donley County, Texas (R9898)

TRACT 74: Lot Fifty (50), Saint's Roost Sec-

tion II, a subdivision out of Survey 2, Block C-3. C.D. Ferris Survey, according to the Plat thereof recorded in Volume 176, Page 398, Deed Record, Donley County, Texas (R9885) TRACT 75: Lot Forty-five (45), Saint's Roost Section II, a subdivision out of Survey 2, Block C-3, C.D. Ferris Survey, according to the Plat

thereof recorded in Volume 176. Page 398. Deed Record, Donley County, Texas (R9880) TRACT 76: Lot Three Hundred and Forty-four (344), of the Saint's Roost Section I, a subdivision out of Survey 2, Block C-3, C.D. Ferris Survey, according to the Plat thereof recorded in Volume 134, Page 53, Deed Record of

Donley County, Texas (R9835) TRACT 77: Lot Three Hundred and Twentyeight (328), of the Saint's Roost Section I, a subdivision out of Survey 2, Block C-3, C.D. Ferris Survey, according to the Plat thereof recorded in Volume 134, Page 53, Deed Record of Donley County, Texas (R9822)

TRACT 78: Lots One Hundred and Eighty-five

(185), One Hundred and Eighty-six (186), and One Hundred and Eighty-seven (187), of the Saint's Roost Section I, a subdivision out of Survey 2, Block C-3, C.D. Ferris Survey, according to the Plat thereof recorded in Volume 134, Page 53, Deed Record of Donley County, Texas

TRACT 79: Lot Eight Hundred and Thirty-nine (839), Red Feather Estates of Sherwood Shores IX, to the City of Howardwick, Donley County, Texas (R9246)

TRACT 80: Lot Three Hundred and Eight (308), of Peyton Place, Sherwood Shores IX, an addition to the City of Howardwick, Donley County, Texas (R8967)

TRACT 81: Lot Eight (8), of Peyton Place 1, Sherwood Shores IX, an addition to the City of Howardwick, Donley County, Texas (R8705) TRACT 82: Lot Two Hundred and Eighty-three (283), Nocona Hills Addition, to the City of Howardwick, Donley County, Texas (R8619) (246), Nocona Hills Addition, to the City of Howardwick, Donley County, Texas (R8584)

TRACT 84: Lot Two Hundred and Twelve (212) Nocona Hills Addition, to the City of Howard wick, Donley County, Texas (R8552)

TRACT 85: Lot Sixty-four (64), Nocona Hills Addition, to the City of Howardwick, Donley County, Texas (R8420) ALL BIDDERS MUST NOW DISPLAY PROOF OF

COMPLIANCE WITH SECTION 34.015 OF THE TEXAS PROPERTY TAX CODE. LEVIED ON the 6 day of January, 2020, as the property of those persons listed above to sat-

isfy taxes, penalties, and interest and all costs of seizure and sale against those persons listed in said Warrant and any other unknown owners in favor of the Taxing Units listed in said Tax Warrants.
GIVEN UNDER MY HAND THIS THE 4th DAY OF, JANUARY 2020. Charles Blackburn

Sheriff, Donley County, Texas

Jake Longan

Shop at Home Support the merchants who support your community.





MADEMONEY WITH THE **CLASSIFIEDS**

It's easy to sell your stuff with a little help from the Big-E Classifieds. Let our sales team help you place

an ad today, in print or online!

Call 806-874-2259 or go to clarendonlive.com.

Enterprise