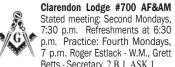
874-2259 Deadline: Monday @ 5 p.m. Prepayment required. Visa / MasterCard accepted.

Call in your ad at

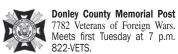
VISA

MEETINGS

12



Stated meeting: Second Mondays, 7:30 p.m. Refreshments at 6:30 p.m. Practice: Fourth Mondays, 7 p.m. Roger Estlack - W.M., Grett Betts - Secretary. 2 B 1, ASK 1



Clarendon Lions Club Regular meeting each Tuesday at noon. Scarlet Estlack, Boss Lion, Roger Estlack, Secretary

Clarendon Chamber of Commerce Regular meeting 1st Thursday each month at 6:00 p.m. at the Clarendon Visitor Center.

Big E Meeting Listings only \$8.50 per month. Call 874-2259 to have your club or organization meeting listed.

ANNOUNCEMENTS

FACILITIES AVAILABLE - Family Reunions, Business Meetings, Club Receptions, Functions, and more. Clarendon Lions Hall, 111 W. Fourth. Call 874-2259 for rental information

> Saints' Roost Museum 610 East Harrington Tuesday - Saturday 10 a.m. to 5 p.m. Open for appointments. Call 874-2746.

SERVICES

CLARENDON ASSISTED LIVING HOME has a lovely room available. Private room with large walk-in closet and personal handicap bathroom. Medicaid or private pay accepted. V.A. Approved. (\$1900.00) 874-5000 ask for Suzie. TXSL# 146016.



THANK YOU

THANK YOU TO EVERYONE who blessed Ken and me with a much needed update to our home for wheelchair accessibility so Ken can

FOR RENT

FOR RENT: 3 bedroom house. Call 678-1825 for more information. FOR RENT: Efficiency apartments, 1 bedroom

(all bills paid) & 2 bedroom (all bills paid except electric). Call Tommy 576-9321.

FOR RENT: 3 bedroom house, 1 bath, large fenced backyard, central heat and air. Must have references.

FOR RENT: 617 West 6th Street. 3 bedroom house, 1 bath.

Call 359-1199 for more information.

HELP WANTED

BEST WESTERN PLUS RED RIVER INN is taking applications for a Housekeeping Attendant. Competitive starting wage. Raises based on performance. Pool and fitness center privileges. Paid vacation. One meal and uniforms provided. Please apply in person.

JOB DESCRIPTION:

Looking for a Code Enforcement Officer to perform inspections concerning violations o local municipal ordinances. Provide assistance to property owners in the abatement of nuisances by enforcing City Ordinances. Issue codes violations, warnings, citations and file formal complaints. Conduct follow-up inspections to ensure code compliance was achieved. Skills/Ability to: Provide excellent public rela-

tions and people skills, to be a good listener and communicator. Strengths in record keeping and organization important. Experience not necessary but welcome. Call 806-839-2724 or send resume to molly@ texascg.com

THE CITY OF CLARENDON is accepting applications for a Public Works Employee-full time (Water/Wastewater Operator). Applicants must have a valid driver's license, and be able to pass a drug/alcohol screen. Successful candidates must be able to perform a variety of tasks associated with safe and proper operations of water-wastewater department equipment, maintenance of vehicles and equipment, proper use of hand tools and power equipment, repair and maintenance of waterwastewater equipment, and knowledge of proper use of personal protective equipment and have received a High School diploma or GED. Applications and a full job description are available at City Hall, 119 S. Sully, P.O. box 1089 Clarendon Texas 79226. Applications will be accepted until 12:00 noon on January 20, 2020. The City of Clarendon is an Equal Opportunity Employer.

SHERIFF'S SALE

NOTICE OF SHERIFF'S SALE THE STATE OF TEXAS COUNTY OF DONLEY

By virtue of Tax Warrant issued out of the 100th District Court of Donley County, Texas in Cause # DTX-19-07559 on the 3rd day of January, 2020, by the Clerk thereof, and to me as Sheriff, directed and delivered, I will proceed to sell at 11:00 am on the 4th day of February, 2020 at the steps of the East Door of the Donley County Courthouse, in Clarendon, Texas, the properties described below: Cause No DTX-19-07559

SHERIFF'S SALE

Classifie

Deed Record of Donley County, Texas (R9593) TRACT 7: Lot Thirty-one (31), of the Saint's Roost Section I, a subdivision out of Survey 2, Block C-3, C.D. Ferris Survey, according to the Plat thereof recorded in Volume 134, Page 53, Deed Record of Donley County, Texas (R9598) **TRACT 8:** Lot Thirty-one (31), Saint's Roost Section II, a subdivision out of Survey 2, Block C-3, C.D. Ferris Survey, according to the Plat thereof recorded in Volume 176, Page 398, Deed Record, Donley County, Texas (R9866) TRACT 9: Lot Eighty-seven (87), of Peyton Place, Sherwood Shores IX, an addition to the City of Howardwick, Donley County, Texas, as shown by a map recorded in Volume 133, Page 655, of the Plat Records of Donley County, Texas (R8814)

TRACT 10: Lot Twenty-six (26), of Pevton Place. Sherwood Shores IX, an addition to the City of Howardwick, Donley County, Texas (R8771) TRACT 11: Lot Twelve (12), of Peyton Place Sherwood Shores IX, an addition to the City of Howardwick, Donley County, Texas, as shown by a map recorded in Volume 133, Page 655. of the Plat Records of Donley County, Texas (R8756)

TRACT 12: Lot Six (6), of Peyton Place, Sherwood Shores IX, an addition to the City of Howardwick, Donley County, Texas, as shown by a map recorded in Volume 133, Page 655, of the Plat Records of Donley County, Texas (R8750)

TRACT 13: Lot One Hundred and Thirty-two (132), of the Saint's Roost Section I, a subdivision out of Survey 2, Block C-3, C.D. Ferris Survey, according to the Plat thereof recorded Volume 134, Page 53, Deed Record of Donley County, Texas (R9687)

TRACT 14: Lot One Hundred and Thirty-three 33), of the Saint's Roost Section I, a subdivision out of Survey 2, Block C-3, C.D. Ferris Survey, according to the Plat thereof recorded in Volume 134, Page 53, Deed Record of Donley County, Texas (R9688)

TRACT 15: Lot One Hundred and Thirty-four (134), of the Saint's Roost Section I, a subdivision out of Survey 2, Block C-3, C.D. Ferris Survey, according to the Plat thereof recorded Volume 134, Page 53, Deed Record of Donley County, Texas (R9689)

TRACT 16: Lot One Hundred and Thirty-five (135), of the Saint's Roost Section I, a subdivision out of Survey 2, Block C-3, C.D. Ferris Survey, according to the Plat thereof recorded in Volume 134, Page 53, Deed Record of Donley County, Texas (R9690)

TRACT 17: Lot Thirty-two (32), Saint's Roost Section II, a subdivision out of Survey 2, Block C-3, C.D. Ferris Survey, according to the Plat thereof recorded in Volume 176, Page 398, Deed Record, Donley County, Texas (R9867) **TRACT 18:** Lot Thirty-three (33), Saint's Roost Section II, a subdivision out of Survey 2, Block C-3, C.D. Ferris Survey, according to the Plat thereof recorded in Volume 176, Page 398, Deed Record, Donley County, Texas (R9868) **TRACT 19:** Lot Thirty-four (34), Saint's Roost Section II, a subdivision out of Survey 2, Block C-3, C.D. Ferris Survey, according to the Plat thereof recorded in Volume 176, Page 398, Deed Record, Donley County, Texas (R9869) TRACT 20: Lot Thirty-five (35). Saint's Roost Section II. a subdivision out of Survey 2. Block C-3, C.D. Ferris Survey, according to the Plat thereof recorded in Volume 176, Page 398, Deed Record, Donley County, Texas (R9870) TRACT 21: Lot Thirty-six (36), Saint's Roost Section II, a subdivision out of Survey 2, Block C-3. C.D. Ferris Survey, according to the Plat thereof recorded in Volume 176, Page 398, Deed Record, Donley County, Texas (R9871) TRACT 22: Lot Thirty-seven (37), Saint's Roost Section II, a subdivision out of Survey 2, Block C-3, C.D. Ferris Survey, according to the Plat thereof recorded in Volume 176, Page 398, Deed Record, Donley County, Texas (R9872) TRACT 23: Lot Thirty-eight (38), Saint's Roost Section II, a subdivision out of Survey 2, Block C-3, C.D. Ferris Survey, according to the Plat thereof recorded in Volume 176, Page 398, Deed Record, Donley County, Texas (R9873) **TRACT 24:** Lot Forty (40), Saint's Roost Section II, a subdivision out of Survey 2, Block C-3, C.D. Ferris Survey, according to the Plat thereof recorded in Volume 176, Page 398, Deed Record, Donley County, Texas (R9875) **TRACT 25:** Lot Forty-one (41), Saint's Roost Section II, a subdivision out of Survey 2, Block C-3, C.D. Ferris Survey, according to the Plat thereof recorded in Volume 176, Page 398, Deed Record, Donley County, Texas (R9876) TRACT 26: Lot Forty-four (44), Saint's Roost Section II, a subdivision out of Survey 2, Block C-3, C.D. Ferris Survey, according to the Plat thereof recorded in Volume 176, Page 398, Deed Record, Donley County, Texas (R9879) TRACT 27: Lot Forty-eight (48), Saint's Roost Section II, a subdivision out of Survey 2, Block C-3. C.D. Ferris Survey, according to the Plat thereof recorded in Volume 176, Page 398, Deed Record, Donley County, Texas (R9883) TRACT 28: Lot Thirty-nine (39), Saint's Roost

SHERIFF'S SALE

Section II. a subdivision out of Survey 2. Block C-3, C.D. Ferris Survey, according to the Plat thereof recorded in Volume 176, Page 398, Deed Record, Donley County, Texas (R9874) TRACT 29: Lot Fifty-one (51), Saint's Roost Section II. a subdivision out of Survey 2, Block C-3. C.D. Ferris Survey, according to the Plat thereof recorded in Volume 176, Page 398, Deed Record, Donley County, Texas (R9886) TRACT 30: Lot Sixty (60), Saint's Roost Sec-

tion II, a subdivision out of Survey 2, Block C-3, C.D. Ferris Survey, according to the Plat thereof recorded in Volume 176. Page 398. Deed Record, Donley County, Texas (R9894) TRACT 31: Lot Eighty-one (81), Saint's Roost Section II, a subdivision out of Survey 2, Block C-3, C.D. Ferris Survey, according to the Plat thereof recorded in Volume 176, Page 398. Deed Record, Donley County, Texas (R9913) TRACT 32: Lot Ninety (90), Saint's Roost Section II, a subdivision out of Survey 2, Block C-3, C.D. Ferris Survey, according to the Plat thereof recorded in Volume 176. Page 398. Deed Record, Donley County, Texas (R9922) TRACT 33: Lot Ninety-four (94), Saint's Roost Section II, a subdivision out of Survey 2, Block C-3, C.D. Ferris Survey, according to the Plat thereof recorded in Volume 176, Page 398, Deed Record, Donley County, Texas (R9925) TRACT 34: Lot Ninety-six (96), Saint's Roost Section II. a subdivision out of Survey 2. Block C-3, C.D. Ferris Survey, according to the Plat thereof recorded in Volume 176, Page 398, Deed Record, Donley County, Texas (R9927) TRACT 35: Lot Ninety-seven (97), Saint's Roost Section II, a subdivision out of Survey 2, Block C-3. C.D. Ferris Survey, according to the Plat thereof recorded in Volume 176, Page 398, Deed Record, Donley County, Texas (R9928) TRACT 36: Lot Ninety-eight (98), Saint's Roost Section II, a subdivision out of Survey 2, Block C-3, C.D. Ferris Survey, according to the Plat thereof recorded in Volume 176. Page 398. Deed Record, Donley County, Texas (R9929) TRACT 37: Lot Ninety-nine (99), Saint's Roost Section II, a subdivision out of Survey 2, Block C-3, C.D. Ferris Survey, according to the Plat thereof recorded in Volume 176, Page 398, Deed Record, Donley County, Texas (R9930) TRACT 38: Lot One Hundred (100), Saint's Roost Section II, a subdivision out of Survey 2, Block C-3, C.D. Ferris Survey, according to the Plat thereof recorded in Volume 176, Page 398, Deed Record, Donley County, Texas (R9931)

TRACT 39: Lot One Hundred and One (101), Saint's Roost Section II, a subdivision out of Survey 2, Block C-3, C.D. Ferris Survey, according to the Plat thereof recorded in Volume 176. Page 398, Deed Record, Donley County, Texas (R9932)

TRACT 40: Lot One Hundred and Two (102), Saint's Roost Section II, a subdivision out of Survey 2, Block C-3, C.D. Ferris Survey, according to the Plat thereof recorded in Volume 176. Page 398, Deed Record, Donley County, Texas (R9933)

TRACT 41: Lot One Hundred and Three (103), Saint's Roost Section II, a subdivision out of Survey 2, Block C-3, C.D. Ferris Survey, according to the Plat thereof recorded in Volume 176. Page 398, Deed Record, Donley County, Texas (R9934)

TRACT 42: Lot One Hundred and Four (104), Saint's Roost Section II, a subdivision out of Survey 2, Block C-3, C.D. Ferris Survey, according to the Plat thereof recorded in Volume 176. Page 398, Deed Record, Donley County, Texas (R9935)

TRACT 43: Lot One Hundred and Six (106), Section II. a subdivision out of Roost Saint's

SHERIFF'S SALE

according to the Plat thereof recorded in Volume 176, Page 398, Deed Record, Donley County, Texas R9993

TRACT 49: Lot One Hundred and Sixty-seven (167), Saint's Roost Section II, a subdivision out of Survey 2, Block C-3, C.D. Ferris Survey, according to the Plat thereof recorded in Volume 176, Page 398, Deed Record, Donley County, Texas (R9994)

TRACT 50: Lot One Hundred and Sixty-eight (168), Saint's Roost Section II, a subdivision out of Survey 2, Block C-3, C.D. Ferris Survey, according to the Plat thereof recorded in Volume 176, Page 398, Deed Record, Donley County, Texas (R9995)

TRACT 51: Lot One Hundred and Sixty-nine (169), Saint's Roost Section II, a subdivision out of Survey 2. Block C-3. C.D. Ferris Survey. according to the Plat thereof recorded in Volume 176, Page 398, Deed Record, Donley County, Texas (R9996)

TRACT 52: Lot One Hundred and Seventy (170). Saint's Roost Section II. a subdivision out of Survey 2, Block C-3, C.D. Ferris Survey, according to the Plat thereof recorded in Volume 176, Page 398, Deed Record, Donley County, Texas (R9997)

TRACT 53: Lot One Hundred and Five (105) Saint's Roost Section II, a subdivision out of Survey 2, Block C-3, C.D. Ferris Survey, according to the Plat thereof recorded in Volume 176, Page 398, Deed Record, Donley County, Texas

TRACT 54: Lot One Hundred and Seventy-one (171). Saint's Roost Section II, a subdivision out of Survey 2. Block C-3. C.D. Ferris Survey. according to the Plat thereof recorded in Volume 176, Page 398, Deed Record, Donley County, Texas (R9998)

TRACT 55: Lot One Hundred and Seventy-two (172), Saint's Roost Section II, a subdivision out of Survey 2. Block C-3. C.D. Ferris Survey. according to the Plat thereof recorded in Volume 176, Page 398, Deed Record, Donley County, Texas (R9999)

TRACT 56: Lot One Hundred and Seventy three (173), Saint's Roost Section II, a subdivision out of Survey 2. Block C-3. C.D. Ferris Survey, according to the Plat thereof recorded in Volume 176, Page 398, Deed Record, Donley County, Texas (R10000)

TRACT 57: Lot One Hundred and Seventy-four (174), Saint's Roost Section II, a subdivision out of Survey 2, Block C-3, C.D. Ferris Survey, according to the Plat thereof recorded in Volume 176, Page 398, Deed Record, Donley County, Texas (R10001)

TRACT 58: Lot One Hundred and Seventy-five (175), Saint's Roost Section II, a subdivision out of Survey 2, Block C-3, C.D. Ferris Survey, according to the Plat thereof recorded in Volume 176, Page 398, Deed Record, Donley County, Texas (R10002)

TRACT 59: Lot Thirteen (13), of Peyton Place, Sherwood Shores IX. an addition to the City of Howardwick, Donley County, Texas, as shown by a map recorded in Volume 133, Page 655, of the Plat Records of Donley County, Texas

TRACT 60: Lot Fourteen (14), of Peyton Place, Sherwood Shores IX, an addition to the City of Howardwick, Donley County, Texas, as shown by a map recorded in Volume 133, Page 655, of the Plat Records of Donley County, Texas (R8758)

TRACT 61: Lot One Hundred and Thirty-nine (139), of Peyton Place, Sherwood Shores IX, an addition to the City of Howardwick. Donley County, Texas, as shown by a map recorded in Volume 133, Page 655, of the Plat Records of Donley County, Texas (R8846) TRACT 62: Lot Two Hundred and Fifty-two (252), of Peyton Place, Sherwood Shores IX, an addition to the City of Howardwick. Donley County, Texas, as shown by a map recorded in Volume 133, Page 655, of the Plat Records of Donley County, Texas (R8923) **TRACT 63:** Lot Two Hundred and Fifty-six (256), of Peyton Place, Sherwood Shores IX, an addition to the City of Howardwick. Donley County, Texas, as shown by a map recorded in Volume 133, Page 655, of the Plat Records of Donley County, Texas (R8927)

SHERIFF'S SALE

Block C-3, C.D. Ferris Survey, according to the Plat thereof recorded in Volume 134, Page 53, Deed Record of Donley County, Texas (R9586) TRACT 68: Lot One Hundred and Fifty-six (156), Saint's Roost Section II, a subdivision out of Survey 2, Block C-3, C.D. Ferris Survey, according to the Plat thereof recorded in Volume 176, Page 398, Deed Record, Donley County, Texas (R9984)

TRACT 69: Lot One Hundred and Fifty-four (154), Saint's Roost Section II, a subdivision out of Survey 2, Block C-3, C.D. Ferris Survey, according to the Plat thereof recorded in Volume 176, Page 398, Deed Record, Donley County, Texas (R9982)

TRACT 70: Lot Eighty-seven (87), Saint's Roost Section II, a subdivision out of Survey 2, Block C-3, C.D. Ferris Survey, according to the Plat thereof recorded in Volume 176. Page 398. Deed Record, Donley County, Texas (R9919) TRACT 71: Lot Eighty-six (86), Saint's Roost

Section II, a subdivision out of Survey 2, Block C-3, C.D. Ferris Survey, according to the Plat thereof recorded in Volume 176, Page 398, Deed Record, Donley County, Texas (R9918) TRACT 72: Lot Sixty-six (66), Saint's Roost Section II, a subdivision out of Survey 2, Block C-3, C.D. Ferris Survey, according to the Plat thereof recorded in Volume 176, Page 398, Deed Record, Donley County, Texas (R9899) **TRACT 73:** Lot Sixty-five (65), Saint's Roost Section II, a subdivision out of Survey 2, Block C-3, C.D. Ferris Survey, according to the Plat thereof recorded in Volume 176, Page 398, Deed Record, Donley County, Texas (R9898) TRACT 74: Lot Fifty (50), Saint's Roost Section II, a subdivision out of Survey 2. Block C-3, C.D. Ferris Survey, according to the Plat thereof recorded in Volume 176, Page 398, Deed Record, Donley County, Texas (R9885) TRACT 75: Lot Forty-five (45), Saint's Roost Section II, a subdivision out of Survey 2, Block C-3. C.D. Ferris Survey, according to the Plat thereof recorded in Volume 176, Page 398, Deed Record, Donley County, Texas (R9880) TRACT 76: Lot Three Hundred and Forty-four (344), of the Saint's Roost Section I, a subdivision out of Survey 2, Block C-3, C.D. Ferris Survey, according to the Plat thereof recorded in Volume 134, Page 53, Deed Record of

Donley County, Texas (R9835) TRACT 77: Lot Three Hundred and Twentyeight (328), of the Saint's Roost Section I, a subdivision out of Survey 2, Block C-3, C.D. Ferris Survey, according to the Plat thereof recorded in Volume 134, Page 53, Deed

Record of Donley County, Texas (R9822) TRACT 78: Lots One Hundred and Eighty-five (185), One Hundred and Eighty-six (186), and One Hundred and Eighty-seven (187), of the Saint's Roost Section I. a subdivision out of Survey 2, Block C-3, C.D. Ferris Survey, according to the Plat thereof recorded in Volume 134 Page 53, Deed Record of Donley County, Texas (R9727)

TRACT 79: Lot Eight Hundred and Thirty-nine (839), Red Feather Estates of Sherwood Shores IX, to the City of Howardwick, Donley County, Texas (R9246)

TRACT 80: Lot Three Hundred and Eight (308) of Peyton Place, Sherwood Shores IX, an addition to the City of Howardwick, Donley County, Texas (R8967)

TRACT 81: Lot Eight (8), of Peyton Place 1, Sherwood Shores IX, an addition to the City of Howardwick, Donley County, Texas (R8705) TRACT 82: Lot Two Hundred and Eighty-three (283). Nocona Hills Addition, to the City of Howardwick, Donley County, Texas (R8619)


TRACT 83: Lot Two Hundred and Forty-six (246), Nocona Hills Addition, to the City of

from the Claude rehab center Bobbie Kidd donated the wood to build a ramp across the front yard. Jerry Mulanax and Roy Monroe did the building labor, and April St. Clair (our daughter) furnished the tractor to move the dirt. A gate was donated and installed.

The Howardwick Fire Flies donated \$400 toward the purchase of a beautiful powered wheelchair that will be shared by the community when needed. There were monetary donations that finished paying for the wheelchair and enough to purchase a transport chair that will also be shared. Thank you all for your prayers and food. Thank you, Brenda Lightfoot, for starting the search for a local wheelchair. We have an awesome God, and we have an awesome community, a little city with a big heart. We love each and every one of you. God Bless you all. Ken & Carol Carden

PUZZLE SOLUTION

_														
	σ	ω		S	S	0	-	S		-	-	0	m	л
т	R	-		ш	ш	в	L	A		ъ	т	-	S	0
G	0	-	-	σ	т		С	-	R	0	z	0	C	т
≥	-	-	m	≥	σ			G	≻	z	S			
S	m	~	m	ъ		~	ъ	₽	S	S	m	0	m	z
		σ	-	₽		Ρ	0				S	≥	л	⊳
≥	z	≥	S			ъ	C	S	S	A		ъ	≥	Ζ
S	0	0		m	z	m	-	⊳	0	S		-	S	⊳
S	0	ㅈ		S	т	S	Þ	-		S	σ	т	т	S
≥	∽	т	≶				D	₽		~	-	D		
-	S	л	≻	-	≥	-	m	≤		ъ	m	≶	0	8
			л	m	D	т			D	m	-	₽	л	0
-	z	0	в	A	c	A	≤		ш	D	A	в	-	Т
л	0	z	m	S		ъ	≥	z	≻	-		Ð	0	т
≥	Ξ	т	D	m		S	Ξ	т	-	~		S	z	≥
_														



PUBLISHER'S NOTICE: All real estate advertising in this newspaper is subject to the Fair Housing Act which makes it illegal to advertise "any preference, limitation, or discrimination based on race, color, religion, sex, handicap, familial status, or national origin, or an intention, to make any such preference, limitation, or discrimination." Familial status includes children under the age of 18 living with parents or legal custodians, pregnant women, and people securing custody of children under 18. This newspaper will not knowingly accept any advertising for real estate which is in violation of the law. Our readers are hereby informed that all dwellings advertised in this newspaper are available on an equal opportunity basis. To complain of discrimination, call HUD toll-free at 1-800-669-9777. The toll-free telephone number of the hearing impaired is 1-800-927-9275

City of Howardwick, et al vs. Owners of Various Properties Located Within the City Limits of Howardwick, Texas, Legal Description:

TRACT 1: Lot Four Hundred and Ninety-six (496), of the Arrowhead Section, of Sherwood Shores IX, an addition to the City of Howardwick, Donley County, Texas (R7224)

TRACT 2: Lot Four Hundred and Ninety-five (495), of the Arrowhead Section, of Sherwood Shores IX. an addition to the City of Howardwick, Donley County, Texas (R7223) TRACT 3: Lot Seventy-three (73), of the Arrowhead Section, of Sherwood Shores IX, an addition to the City of Howardwick, Donley County, Texas (R6917)

TRACT 4: Lot Four Hundred and Ninety-seven (497), of the Arrowhead Section, of Sherwood Shores IX, an addition to the City of Howardwick, Donley County, Texas (R7225)

TRACT 5: Lot Twenty-two (22), of the Saint's Roost Section I. a subdivision out of Survey 2. Block C-3, C.D. Ferris Survey, according to the Plat thereof recorded in Volume 134, Page 53, Deed Record of Donley County, Texas (R9591) TRACT 6: Lot Twenty-four (24), of the Saint's Roost Section I, a subdivision out of Survey 2, Block C-3, C.D. Ferris Survey, according to the Plat thereof recorded in Volume 134, Page 53, Survey 2, Block C-3, C.D. Ferris Survey, according to the Plat thereof recorded in Volume 176, Page 398, Deed Record, Donley County, Texas (R9937

TRACT 44: Lot One Hundred and Thirty-three (133), Saint's Roost Section II, a subdivision out of Survey 2, Block C-3, C.D. Ferris Survey, according to the Plat thereof recorded in Volume 176, Page 398, Deed Record, Donley County, Texas (R9961)

TRACT 45: Lot One Hundred and Thirty-four (134), Saint's Roost Section II, a subdivision out of Survey 2, Block C-3, C.D. Ferris Survey, according to the Plat thereof recorded in Volume 176, Page 398, Deed Record, Donley County, Texas (R9962)

TRACT 46: Lot One Hundred and Thirty-seven (137), Saint's Roost Section II, a subdivision out of Survey 2, Block C-3, C.D. Ferris Survey, according to the Plat thereof recorded in Volume 176, Page 398, Deed Record, Donley County, Texas (R9965)

TRACT 47: Lot One Hundred and Fifty-seven (157), Saint's Roost Section II, a subdivision out of Survey 2, Block C-3, C.D. Ferris Survey, according to the Plat thereof recorded in Volume 176, Page 398, Deed Record, Donley County, Texas (R9985)

TRACT 48: Lot One Hundred and Sixty-six (166), Saint's Roost Section II, a subdivision out of Survey 2, Block C-3, C.D. Ferris Survey, TRACT 64: Lot Two Hundred and Sixty-seven (267), of Peyton Place, Sherwood Shores IX, an addition to the City of Howardwick, Donley County, Texas, as shown by a map recorded in Volume 133, Page 655, of the Plat Records of Donley County, Texas (R8936)

TRACT 65: Lot Thirty-two (32), of the Saint's Roost Section I, a subdivision out of Survey 2, Block C-3, C.D. Ferris Survey, according to the Plat thereof recorded in Volume 134, Page 53, Deed Record of Donley County, Texas (R9599) TRACT 66: Lot Nineteen (19), of the Saint's Roost Section I, a subdivision out of Survey 2, Block C-3, C.D. Ferris Survey, according to the Plat thereof recorded in Volume 134, Page 53, Deed Record of Donley County, Texas (R9589) TRACT 67: Lot Thirteen (13), of the Saint's Roost Section I, a subdivision out of Survey 2,

Howardwick, Donley County, Texas (R8584) TRACT 84: Lot Two Hundred and Twelve (212), Nocona Hills Addition, to the City of Howard wick, Donley County, Texas (R8552)

TRACT 85: Lot Sixty-four (64), Nocona Hills Addition, to the City of Howardwick, Donley

County, Texas (R8420) ALL BIDDERS MUST NOW DISPLAY PROOF OF COMPLIANCE WITH SECTION 34.015 OF THE TEXAS PROPERTY TAX CODE.

LEVIED ON the 6 day of January, 2020, as the property of those persons listed above to satisfy taxes, penalties, and interest and all costs of seizure and sale against those persons listed in said Warrant and any other unknown owners in favor of the Taxing Units listed in said Tax Warrants.

GIVEN UNDER MY HAND THIS THE 4th DAY OF, JANUARY 2020.

Charles Blackburn Sheriff, Donley County, Texas Jake Longan Deputy

Shop at Home Support the merchants who support your community.

MADE MONEY WITH THE CLASSIFIEDS

It's easy to sell your stuff with a little help from the Big-E Classifieds. Let our sales team help you place an ad today, in print or online!

Call 806-874-2259 or go to clarendonlive.com.

