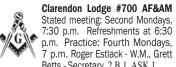
Call in your ad at 874-2259 Deadline: Monday @ 5 p.m. Prepayment required.

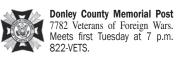
Visa / MasterCard accepted.



## MEETINGS



Stated meeting: Second Mondays, 7:30 p.m. Refreshments at 6:30 p.m. Practice: Fourth Mondays, 7 p.m. Roger Estlack - W.M., Grett Betts - Secretary. 2 B 1, ASK 1



Clarendon Lions Club Regular meeting each Tuesday at noon. Scarlet Estlack, Boss Lion. Roger Estlack, Secretary

Clarendon Chamber of Commerce Regular meeting 1st Thursday each month at 6:00 p.m. at the Clarendon Visitor Center.

# **Big E Meeting Listings** only \$8.50 per month. Call 874-2259 to have your club or

organization meeting listed.

# ANNOUNCEMENTS

FACILITIES AVAILABLE - Family Reunions, Receptions. Meetings. Club Business Functions, and more. Clarendon Lions Hall, 111 W. Fourth. Call 874-2259 for rental information

> Saints' Roost Museum 610 East Harrington Tuesday - Saturday 10 a.m. to 5 p.m. Open for appointments. Call 874-2746.

## SERVICES

CLARENDON ASSISTED LIVING HOME has a lovely room available. Private room with large walk-in closet and personal handicap bathroom. Medicaid or private pay accepted. V.A. Approved. (\$1900.00) 874-5000 ask for Suzie. TXSL# 146016.



# THANK YOU

THE FAMILY OF DAN HALL would like to express their appreciation for the many thoughts, prayers, and gestures of love not FOR RENT: 3 bedroom house. Call 678-1825 for more information.

FOR RENT

Ø

FOR RENT: Efficiency apartments, 1 bedroom (all bills paid) & 2 bedroom (all bills paid except electric). Call Tommy 576-9321.

FOR RENT: 3 bedroom house, 1 bath, large fenced backyard, central heat and air. Must have references

FOR RENT: 617 West 6th Street. 3 bedroom house, 1 bath.

Call 359-1199 for more information.

# **HELP WANTED**

HEDLEY SENIOR CITIZENS is looking for Kitchen help. Please apply in person. 856-0143

BEST WESTERN PLUS RED RIVER INN is taking applications for a Housekeeping Attendant. Competitive starting wage. Raises based on performance. Pool and fitness center privileges. Paid vacation. One meal and uniforms provided. Please apply in person.

## JOB DESCRIPTION:

Looking for a Code Enforcement Officer to perform inspections concerning violations to local municipal ordinances. Provide assistance to property owners in the abatement of nuisances by enforcing City Ordinances. Issue codes violations, warnings, citations and file formal complaints. Conduct follow-up inspections to ensure code compliance was achieved.

Skills/Ability to: Provide excellent public relations and people skills, to be a good listener and communicator. Strengths in record keeping and organization important. Experience not necessary but welcome. Call 806-839-2724 or send resume to molly@ texascg.com

# SHERIFF'S SALE

## LOCAL PROPERTY TAXES DUE IN JANUARY

This notice is a reminder to those who have not paid their 2019 taxes.

Taxes not paid on or before January 31 will incur penalty and interest of 7% if paid in February. The amount increases each month thereafter until the tax is paid. Accounts unpaid on July 1 will incur an additional 20% collection penalty in addition to the regular penalty and interest of 18%. Texas state law prescribes the penalty and interest amounts. Ouarter Payment Plan on Homestead property: If you have an over 65 or disabled exemption or are the surviving spouse of a disabled veteran, you may request to pay your property tax in 4 equal payments without penalty and interest. To apply, you must pay one-fourth of the total tax due before February 1. Delinguent notices will be mailed in May to those who still owe 2019 tax at that time. Par-

tial payments will be accepted. Tax payments may be mailed to the Donley Appraisal District at PO Box 1220, Clarendon TX 79226.

#### NOTICE OF SHERIFF'S SALE THE STATE OF TEXAS **COUNTY OF DONLEY** Warrant issued out of the virtue of Tax

# **SHERIFF'S SALE**

**Classifie** 

Roost Section L a subdivision out of Survey 2. Block C-3, C.D. Ferris Survey, according to the Plat thereof recorded in Volume 134, Page 53, Deed Record of Donley County, Texas (R9591) TRACT 6: Lot Twenty-four (24), of the Saint's Roost Section I, a subdivision out of Survey 2, Block C-3, C.D. Ferris Survey, according to the Plat thereof recorded in Volume 134, Page 53, Deed Record of Donley County, Texas (R9593) TRACT 7: Lot Thirty-one (31), of the Saint's Roost Section I, a subdivision out of Survey 2, Block C-3, C.D. Ferris Survey, according to the Plat thereof recorded in Volume 134, Page 53, Deed Record of Donley County, Texas (R9598) TRACT 8: Lot Thirty-one (31), Saint's Roost Section II, a subdivision out of Survey 2, Block C-3, C.D. Ferris Survey, according to the Plat thereof recorded in Volume 176, Page 398, Deed Record, Donley County, Texas (R9866) TRACT 9: Lot Eighty-seven (87), of Pevton Place, Sherwood Shores IX, an addition to the City of Howardwick, Donley County, Texas, as shown by a map recorded in Volume 133, Page 655, of the Plat Records of Donley County, Texas (R8814)

TRACT 10: Lot Twenty-six (26), of Peyton Place, Sherwood Shores IX, an addition to the City of Howardwick, Donley County, Texas (R8771) TRACT 11: Lot Twelve (12), of Peyton Place, Sherwood Shores IX, an addition to the City of Howardwick, Donley County, Texas, as shown by a map recorded in Volume 133. Page 655. of the Plat Records of Donley County, Texas

TRACT 12: Lot Six (6), of Peyton Place, Sherwood Shores IX, an addition to the City of Howardwick, Donley County, Texas, as shown by a map recorded in Volume 133, Page 655, the Plat Records of Donley County, Texas (R8750)

**TRACT 13:** Lot One Hundred and Thirty-two (132), of the Saint's Roost Section I, a subdivision out of Survey 2, Block C-3, C.D. Ferris Survey, according to the Plat thereof recorded in Volume 134, Page 53, Deed Record of Donley County, Texas (R9687)

TRACT 14: Lot One Hundred and Thirty-three (133), of the Saint's Roost Section I, a subdivision out of Survey 2, Block C-3, C.D. Ferris Survey, according to the Plat thereof recorded in Volume 134, Page 53, Deed Record of Donley County, Texas (R9688)

TRACT 15: Lot One Hundred and Thirty-four (134), of the Saint's Roost Section I, a subdivision out of Survey 2, Block C-3, C.D. Ferris Survey, according to the Plat thereof recorded in Volume 134, Page 53, Deed Record of Donley County, Texas (R9689)

TRACT 16: Lot One Hundred and Thirty-five (135), of the Saint's Roost Section I, a subdivision out of Survey 2, Block C-3, C.D. Ferris Survey, according to the Plat thereof recorded Volume 134, Page 53, Deed Record of Donley County, Texas (R9690)

TRACT 17: Lot Thirty-two (32), Saint's Roost Section II, a subdivision out of Survey 2, Block C-3, C.D. Ferris Survey, according to the Plat thereof recorded in Volume 176. Page 398. Deed Record, Donley County, Texas (R9867) TRACT 18: Lot Thirty-three (33), Saint's Roost Section II, a subdivision out of Survey 2, Block C-3, C.D. Ferris Survey, according to the Plat thereof recorded in Volume 176, Page 398, Deed Record, Donley County, Texas (R9868) **TRACT 19:** Lot Thirty-four (34), Saint's Roost Section II, a subdivision out of Survey 2, Block C-3, C.D. Ferris Survey, according to the Plat thereof recorded in Volume 176, Page 398, Deed Record, Donley County, Texas (R9869) TRACT 20: Lot Thirty-five (35), Saint's Roost Section II. a subdivision out of Survey 2. Block

C-3, C.D. Ferris Survey, according to the Plat

## **SHERIFF'S SALE**

### thereof recorded in Volume 176. Page 398. Deed Record, Donley County, Texas (R9879) TRACT 27: Lot Forty-eight (48), Saint's Roost Section II, a subdivision out of Survey 2, Block C-3, C.D. Ferris Survey, according to the Plat thereof recorded in Volume 176, Page 398, Deed Record, Donley County, Texas (R9883) **TRACT 28:** Lot Thirty-nine (39), Saint's Roost Section II, a subdivision out of Survey 2, Block C-3, C.D. Ferris Survey, according to the Plat thereof recorded in Volume 176, Page 398, Deed Record, Donley County, Texas (R9874) TRACT 29: Lot Fifty-one (51), Saint's Roost Section II. a subdivision out of Survey 2. Block C-3, C.D. Ferris Survey, according to the Plat thereof recorded in Volume 176, Page 398, Deed Record, Donley County, Texas (R9886) TRACT 30: Lot Sixty (60), Saint's Roost Section II, a subdivision out of Survey 2, Block C-3, C.D. Ferris Survey, according to the Plat thereof recorded in Volume 176, Page 398, Deed Record, Donley County, Texas (R9894) TRACT 31: Lot Eighty-one (81), Saint's Roost Section II, a subdivision out of Survey 2, Block C-3, C.D. Ferris Survey, according to the Plat thereof recorded in Volume 176, Page 398, Deed Record, Donley County, Texas (R9913) TRACT 32: Lot Ninety (90), Saint's Roost Section II, a subdivision out of Survey 2, Block C-3, C.D. Ferris Survey, according to the Plat thereof recorded in Volume 176, Page 398, Deed Record, Donley County, Texas (R9922) TRACT 33: Lot Ninety-four (94), Saint's Roost Section II, a subdivision out of Survey 2, Block C-3, C.D. Ferris Survey, according to the Plat thereof recorded in Volume 176, Page 398, Deed Record, Donley County, Texas (R9925) **TRACT 34:** Lot Ninety-six (96), Saint's Roost Section II, a subdivision out of Survey 2, Block C-3, C.D. Ferris Survey, according to the Plat thereof recorded in Volume 176, Page 398, Deed Record, Donley County, Texas (R9927) TRACT 35: Lot Ninety-seven (97), Saint's Roost Section II. a subdivision out of Survey 2. Block C-3, C.D. Ferris Survey, according to the Plat thereof recorded in Volume 176, Page 398, Deed Record, Donley County, Texas (R9928) TRACT 36: Lot Ninety-eight (98), Saint's Roost Section II, a subdivision out of Survey 2, Block C-3. C.D. Ferris Survey, according to the Plat

thereof recorded in Volume 176, Page 398, Deed Record, Donley County, Texas (R9929) TRACT 37: Lot Ninety-nine (99), Saint's Roost Section II, a subdivision out of Survey 2, Block C-3, C.D. Ferris Survey, according to the Plat thereof recorded in Volume 176, Page 398, Deed Record, Donley County, Texas (R9930) TRACT 38: Lot One Hundred (100), Saint's Roost Section II, a subdivision out of Survey 2, Block C-3, C.D. Ferris Survey, according to the Plat thereof recorded in Volume 176. Page 398, Deed Record, Donley County, Texas

(R9931) TRACT 39: Lot One Hundred and One (101) Saint's Roost Section II, a subdivision out of Survey 2, Block C-3, C.D. Ferris Survey, according to the Plat thereof recorded in Volume 176. Page 398, Deed Record, Donley County, Texas (R9932)

TRACT 40: Lot One Hundred and Two (102), Saint's Roost Section II, a subdivision out of Survey 2, Block C-3, C.D. Ferris Survey, according to the Plat thereof recorded in Volume 176, Page 398, Deed Record, Donley County, Texas (R9933)

TRACT 41: Lot One Hundred and Three (103), Saint's Roost Section II, a subdivision out of Survey 2, Block C-3, C.D. Ferris Survey, according to the Plat thereof recorded in Volume 176, Page 398. Deed Record. Donley County. Texas TRACT 42: Lot One Hundred and Four (104), Saint's Roost Section II, a subdivision out of Survey 2, Block C-3, C.D. Ferris Survey, according to the Plat thereof recorded in Volume 176 Page 398, Deed Record, Donley County, Texas (R9935) TRACT 43: Lot One Hundred and Six (106), Saint's Roost Section II, a subdivision out of Survey 2, Block C-3, C.D. Ferris Survey, according to the Plat thereof recorded in Volume 176. Page 398, Deed Record, Donley County, Texas (R9937)

## **SHERIFF'S SALE**

(157), Saint's Roost Section II, a subdivision out of Survey 2, Block C-3, C.D. Ferris Survey, according to the Plat thereof recorded in Volume 176, Page 398, Deed Record, Donley County, Texas (R9985)

TRACT 48: Lot One Hundred and Sixty-six (166), Saint's Roost Section II, a subdivision out of Survey 2, Block C-3, C.D. Ferris Survey, according to the Plat thereof recorded in Volume 176, Page 398, Deed Record, Donley County, Texas R9993)

# TRACT 49: Lot One Hundred and Sixty-seven

(167). Saint's Roost Section II. a subdivision out of Survey 2, Block C-3, C.D. Ferris Survey, according to the Plat thereof recorded in Volume 176, Page 398, Deed Record, Donley County, Texas (R9994)

TRACT 50: Lot One Hundred and Sixty-eight (168). Saint's Roost Section II, a subdivision out of Survey 2, Block C-3, C.D. Ferris Survey, according to the Plat thereof recorded in Volume 176, Page 398, Deed Record, Donley County, Texas (R9995)

TRACT 51: Lot One Hundred and Sixty-nine (169). Saint's Roost Section II. a subdivision out of Survey 2, Block C-3, C.D. Ferris Survey, according to the Plat thereof recorded in Volume 176, Page 398, Deed Record, Donley County, Texas (R9996)

**TRACT 52:** Lot One Hundred and Seventy (170), Saint's Roost Section II, a subdivision out of Survey 2, Block C-3, C.D. Ferris Survey, according to the Plat thereof recorded in Volume 176, Page 398, Deed Record, Donley County, Texas (R9997)

TRACT 53: Lot One Hundred and Five (105). Saint's Roost Section II. a subdivision out of Survey 2, Block C-3, C.D. Ferris Survey, according to the Plat thereof recorded in Volume 176, Page 398, Deed Record, Donley County, Texas (R9936)

TRACT 54: Lot One Hundred and Seventy-one (171), Saint's Roost Section II, a subdivision out of Survey 2, Block C-3, C.D. Ferris Survey, according to the Plat thereof recorded in Volume 176, Page 398, Deed Record, Donley County, Texas (R9998)

TRACT 55: Lot One Hundred and Seventy-two (172). Saint's Roost Section II. a subdivision out of Survey 2, Block C-3, C.D. Ferris Survey, according to the Plat thereof recorded in Volume 176, Page 398, Deed Record, Donley County, Texas (R9999)

TRACT 56: Lot One Hundred and Seventythree (173), Saint's Roost Section II, a subdivision out of Survey 2, Block C-3, C.D. Ferris Survey, according to the Plat thereof recorded in Volume 176, Page 398, Deed Record, Donley County, Texas (R10000)

TRACT 57: Lot One Hundred and Seventy-four (174). Saint's Roost Section II. a subdivision out of Survey 2, Block C-3, C.D. Ferris Survey, according to the Plat thereof recorded in Volume 176, Page 398, Deed Record, Donley County, Texas (R10001)

TRACT 58: Lot One Hundred and Seventy-five (175). Saint's Roost Section II. a subdivision out of Survey 2, Block C-3, C.D. Ferris Survey, according to the Plat thereof recorded in Volume 176, Page 398, Deed Record, Donley County, Texas (R10002)

TRACT 59: Lot Thirteen (13), of Peyton Place, Sherwood Shores IX. an addition to the City of Howardwick, Donley County, Texas, as shown by a map recorded in Volume 133, Page 655, of the Plat Records of Donley County, Texas (R8757)

TRACT 60: Lot Fourteen (14), of Peyton Place, Sherwood Shores IX, an addition to the City of lowardwick, Donley County, Texas, as shown by a map recorded in Volume 133, Page 655, of the Plat Records of Donley County, Texas (R8758) TRACT 61: Lot One Hundred and Thirty-nine (139), of Peyton Place, Sherwood Shores IX, an addition to the City of Howardwick, Donley County, Texas, as shown by a map recorded in Volume 133, Page 655, of the Plat Records of Donley County, Texas (R8846) TRACT 62: Lot Two Hundred and Fifty-two (252), of Peyton Place, Sherwood Shores IX, an addition to the City of Howardwick, Donley County, Texas, as shown by a map recorded in Volume 133, Page 655, of the Plat Records of Donley County, Texas (R8923)

## **SHERIFF'S SALE**

Deed Record of Donley County, Texas (R9599) **TRACT 66:** Lot Nineteen (19), of the Saint's Roost Section I, a subdivision out of Survey 2, Block C-3, C.D. Ferris Survey, according to the Plat thereof recorded in Volume 134, Page 53, Deed Record of Donley County, Texas (R9589) TRACT 67: Lot Thirteen (13), of the Saint's Roost Section I. a subdivision out of Survey 2. Block C-3, C.D. Ferris Survey, according to the Plat thereof recorded in Volume 134, Page 53, Deed Record of Donley County, Texas (R9586) TRACT 68: Lot One Hundred and Fifty-six (156), Saint's Roost Section II, a subdivision out of Survey 2, Block C-3, C.D. Ferris Survey,

according to the Plat thereof recorded in Volume 176, Page 398, Deed Record, Donley County, Texas (R9984)

TRACT 69: Lot One Hundred and Fifty-four (154), Saint's Roost Section II, a subdivision out of Survey 2. Block C-3. C.D. Ferris Survey. according to the Plat thereof recorded in Volume 176, Page 398, Deed Record, Donley County, Texas (R9982)

TRACT 70: Lot Eighty-seven (87), Saint's Roost Section II, a subdivision out of Survey 2, Block C-3, C.D. Ferris Survey, according to the Plat thereof recorded in Volume 176, Page 398, Deed Record, Donley County, Texas (R9919) TRACT 71: Lot Eighty-six (86), Saint's Roost Section II, a subdivision out of Survey 2, Block C-3, C.D. Ferris Survey, according to the Plat thereof recorded in Volume 176, Page 398, Deed Record, Donley County, Texas (R9918) TRACT 72: Lot Sixty-six (66), Saint's Roost Section II, a subdivision out of Survey 2, Block C-3, C.D. Ferris Survey, according to the Plat thereof recorded in Volume 176, Page 398, Deed Record, Donley County, Texas (R9899) TRACT 73: Lot Sixty-five (65), Saint's Roost Section II, a subdivision out of Survey 2, Block C-3, C.D. Ferris Survey, according to the Plat thereof recorded in Volume 176, Page 398, Deed Record, Donley County, Texas (R9898) TRACT 74: Lot Fifty (50), Saint's Roost Section II, a subdivision out of Survey 2, Block C-3, C.D. Ferris Survey, according to the Plat

thereof recorded in Volume 176, Page 398, Deed Record, Donley County, Texas (R9885) TRACT 75: Lot Forty-five (45), Saint's Roost Section II, a subdivision out of Survey 2, Block C-3, C.D. Ferris Survey, according to the Plat thereof recorded in Volume 176, Page 398, Deed Record, Donley County, Texas (R9880)

TRACT 76: Lot Three Hundred and Forty-four (344), of the Saint's Roost Section I, a subdivision out of Survey 2, Block C-3, C.D. Ferris Survey, according to the Plat thereof recorded in Volume 134, Page 53, Deed Record of Donley County, Texas (R9835)

TRACT 77: Lot Three Hundred and Twenty eight (328), of the Saint's Roost Section I, a subdivision out of Survey 2, Block C-3, C.D. Ferris Survey, according to the Plat thereof recorded in Volume 134, Page 53, Deed Record of Donley County, Texas (R9822)

TRACT 78: Lots One Hundred and Eighty-five (185), One Hundred and Eighty-six (186), and One Hundred and Eighty-seven (187), of the Saint's Roost Section I, a subdivision out of Survey 2, Block C-3, C.D. Ferris Survey, according to the Plat thereof recorded in Volume 134, Page 53, Deed Record of Donley County, Texas (R9727

TRACT 79: Lot Eight Hundred and Thirty-nine (839), Red Feather Estates of Sherwood Shores IX, to the City of Howardwick, Donley County, Texas (R9246)

TRACT 80: Lot Three Hundred and Eight (308). of Pevton Place. Sherwood Shores IX. an addi tion to the City of Howardwick. Donley County. Texas (R896) TRACT 81: Lot Eight (8), of Peyton Place 1, Sherwood Shores IX, an addition to the City of Howardwick, Donley County, Texas (R8705) **TRACT 82:** Lot Two Hundred and Eighty-three (283), Nocona Hills Addition, to the City of Howardwick, Donley County, Texas (R8619) TRACT 83: Lot Two Hundred and Forty-six (246), Nocona Hills Addition, to the City of Howardwick, Donley County, Texas (R8584) TRACT 84: Lot Two Hundred and Twelve (212), Nocona Hills Addition, to the City of Howard-wick, Donley County, Texas (R8552) TRACT 85: Lot Sixty-four (64), Nocona Hills Addition, to the City of Howardwick, Donley County, Texas (R8420) ALL BIDDERS MUST NOW DISPLAY PROOF OF COMPLIANCE WITH SECTION 34.015 OF THE TEXAS PROPERTY TAX CODE. LEVIED ON the 6 day of January, 2020, as the property of those persons listed above to satisfy taxes, penalties, and interest and all costs of seizure and sale against those persons listed in said Warrant and any other unknown owners in favor of the Taxing Units listed in said Tax Warrants. GIVEN UNDER MY HAND THIS THE 4th DAY OF. JANUARY 2020.

only at Dan's passing but during his stay at the Memphis Convalescent Home. Dan's family would like to sav a special thank you to the Calvary Baptist Church family for the family luncheon and the wonderful memorial service. Thank you to the Clarendon community for providing food and supplies, home visits, flowers, and phone calls. Your attendance at Dan's memorial service was such a tribute to his life. We want to thank Donley County State Bank, the Pattens of Stocking Ice Cream Parlor, and Robertson Funeral Home for the special love and care shown to Dan's family. Family of Dan Hall

## PUZZLE SOLUTION

		D	≥	≤		σ	т	σ		⊼	S	н		
		0	Z	Þ		т	C	Þ		ш	0	т		
⊳	T	S	A	в		G	C	в		ш	-	0	0	Ρ
~	-	т	-	-	G	Þ		т	c	z	Þ	-	Þ	ω
т	0	S	т	z	т	s		S	0	ш	л	т	ч	S
			A	т	Я	C		т	-	s	-			
л	m	-	S	S	A	s		S	ш	-	Þ	ω	ш	D
≤	B	Þ										A	R	⊳
⊳	z	z	A	S	0	Т		S	ш	G	D	-	л	ω
			$\leq$	C	ъ	A		т	-	₽	л			
S	-	≤	A	-	А	s		ш	ω	ω	m	-	z	m
т	-	Þ	-	п	z	-		D	ш	п	A	R	-	S
≶	0	-	G	A		D	A	ω		т	D	-	т	0
		ш	A	Т		-	L	ш		s	ш	Ρ		
		S	≤	т		М	A	σ		т	D	т		

100th District Court of Donley County, Texas in Cause # DTX-19-07559 on the 3rd day of January, 2020, by the Clerk thereof, and to me as Sheriff, directed and delivered. I will proceed to sell at 11:00 am on the 4th day of February, 2020 at the steps of the East Door of the Donley County Courthouse, in Clarendon, Texas, the properties described below: Cause No DTX-19-07559 City of Howardwick, et al vs. Owners of Various Properties Located Within the City Limits of Howardwick, Texas. Legal Description: **TRACT 1:** Lot Four Hundred and Ninety-six (496), of the Arrowhead Section, of Sherwood Shores IX, an addition to the City of Howardwick, Donley County, Texas (R7224)

TRACT 2: Lot Four Hundred and Ninety-five (495), of the Arrowhead Section, of Sherwood Shores IX, an addition to the City of Howardwick, Donley County, Texas (R7223) TRACT 3: Lot Seventy-three (73), of the Arrowhead Section, of Sherwood Shores IX, an addition to the City of Howardwick, Donley County,

Texas (R6917) **TRACT 4:** Lot Four Hundred and Ninety-seven (497), of the Arrowhead Section, of Sherwood Shores IX, an addition to the City of Howardwick, Donley County, Texas (R7225)

thereof recorded in Volume 176, Page 398, Deed Record, Donley County, Texas (R9870) **TRACT 21:** Lot Thirty-six (36), Saint's Roost Section II, a subdivision out of Survey 2, Block C-3, C.D. Ferris Survey, according to the Plat thereof recorded in Volume 176, Page 398, Deed Record, Donley County, Texas (R9871) TRACT 22: Lot Thirty-seven (37), Saint's Roost Section II, a subdivision out of Survey 2, Block C-3, C.D. Ferris Survey, according to the Plat thereof recorded in Volume 176, Page 398, Deed Record, Donley County, Texas (R9872) TRACT 23: Lot Thirty-eight (38), Saint's Roost Section II, a subdivision out of Survey 2, Block C-3, C.D. Ferris Survey, according to the Plat thereof recorded in Volume 176, Page 398, Deed Record, Donley County, Texas (R9873) **TRACT 24:** Lot Forty (40), Saint's Roost Section II, a subdivision out of Survey 2, Block C-3, C.D. Ferris Survey, according to the Plat thereof recorded in Volume 176, Page 398, Deed Record, Donley County, Texas (R9875) **TRACT 25:** Lot Forty-one (41), Saint's Roost Section II, a subdivision out of Survey 2, Block C-3, C.D. Ferris Survey, according to the Plat thereof recorded in Volume 176, Page 398, Deed Record, Donley County, Texas (R9876) **TRACT 26:** Lot Forty-four (44), Saint's Roost Section II, a subdivision out of Survey 2, Block TRACT 5: Lot Twenty-two (22), of the Saint's C-3, C.D. Ferris Survey, according to the Plat

TRACT 44: Lot One Hundred and Thirty-three (133), Saint's Roost Section II, a subdivision out of Survey 2, Block C-3, C.D. Ferris Survey, according to the Plat thereof recorded in Volume 176, Page 398, Deed Record, Donley County, Texas (R9961)

TRACT 45: Lot One Hundred and Thirty-four (134), Saint's Roost Section II, a subdivision out of Survey 2, Block C-3, C.D. Ferris Survey, according to the Plat thereof recorded in Volume 176, Page 398, Deed Record, Donley County, Texas (R9962)

TRACT 46: Lot One Hundred and Thirty-seven (137), Saint's Roost Section II, a subdivision out of Survey 2, Block C-3, C.D. Ferris Survey, according to the Plat thereof recorded in Volume 176, Page 398, Deed Record, Donley County, Texas (R9965)


TRACT 47: Lot One Hundred and Fifty-seven

**TRACT 63:** Lot Two Hundred and Fifty-six (256), of Peyton Place, Sherwood Shores IX, an addition to the City of Howardwick, Donley County, Texas, as shown by a map recorded in Volume 133, Page 655, of the Plat Records of Donley County, Texas (R8927)

**TRACT 64:** Lot Two Hundred and Sixty-seven (267), of Peyton Place, Sherwood Shores IX, an addition to the City of Howardwick, Donley County, Texas, as shown by a map recorded in Volume 133, Page 655, of the Plat Records of Donley County, Texas (R8936)

**TRACT 65:** Lot Thirty-two (32), of the Saint's Roost Section I, a subdivision out of Survey 2, Block C-3, C.D. Ferris Survey, according to the Plat thereof recorded in Volume 134, Page 53,

Charles Blackburn Sheriff, Donley County, Texas Jake Longan Deputy



PUBLISHER'S NOTICE: All real estate advertising in this newspaper is subject to the Fair Housing Act which makes it illegal to advertise "any preference, limitation, or discrimination based on race, color, religion, sex, handicap, familial status, or national origin, or an intention, to make any such preference, limitation, or discrimination." Familial status includes children under the age of 18 living with parents or legal custodians, pregnant women, and people securing custody of children under 18. This newspaper will not knowingly accept any advertising for real estate which is in violation of the law. Our readers are hereby informed that all dwellings advertised in this newspaper are available on an equal opportunity basis. To complain of discrimination, call HUD toll-free at 1-800-669-9777. The toll-free telephone number of the hearing impaired is 1-800-927-9275.



# MADE MONEY WITH THE CLASSIFIEDS

It's easy to sell your stuff with a little help from the Big-E Classifieds. Let our sales team help you place an ad today, in print or online!

Call 806-874-2259 or go to clarendonlive.com.

